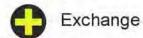
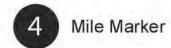

## MAP SYMBOL LEGEND

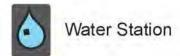


Tenth-Mile Marker

















## Van 1 -- Legs 1-6 -- 33.1 Miles



## **OVERVIEW:**

Van 2 will be picking up the shirts at exchange 6. Please have everyone try them on and exchange here as needed.

Absolutely no Ragnar Vehicles will be allowed to cross the Powder Point Bridge. All team vehicles must access Exchange 6 from the north using Canal Street.

START LINE ADDRESS: DCR Nantasket Beach 175 Hull Shore Drive Hull, MA 02045 Open/Close: 7:30AM-8:00 PM

EXCHANGE 6 ADDRESS: Exchange 6 Address: Duxbury Beach 150 Gurnet Road Duxbury, MA 02332 42° 3'20.99"N 70°38'48.29"W

INACTIVE VAN DIRECTIONS TO EXCHANGE 6:

Van 2, the inactive van, should bypass the Start Line and drive straight to Exchange 6 using Highway 3. This van will meet the active van (legs 1-6) at Exchange 6 in Duxbury.

0.0 Depart Start Line heading south on Nantasket Avenue

1.6 Continue STRAIGHT (S) onto Hull Street

3.2 LEFT (E) onto Highway 3A 17.6 LEFT (E) onto Ocean Street

17.9 RIGHT (S) onto Webster Street 20.2 LEFT (E) onto Careswell Street

20.2 LEFT (E) onto Careswell Street 20.7 RIGHT (S) onto Canal Street

22.4 Arrive at Exchange 6

