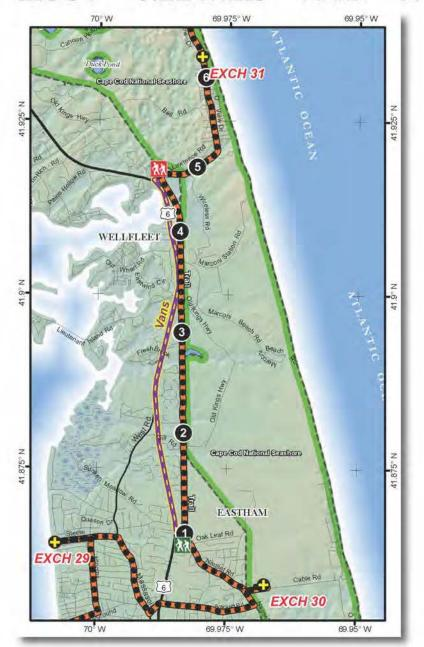
LEG 31 -- 6.22 MILES -- HARD -- PARTIAL VAN SUPPORT



LEG 31 -- 6.22 MILES -- HARD

White Crest Beach 740 Ocean View Drive Wellfleet, MA 02667 41°56'3.22"N 69°58'49.95"W

6:15 AM-4:00 PM

Runners and vans will be separated for the first part of this leg. It is recommended that runners carry water.

Ragnar Vehicles are not allowed to pull in to Marconi Beach Road. The NPS will have a Ranger asking you to leave. Please cooperate and do not pull in so we can continue to use NPS property in the future.

LEG LEGEND:

0.0 Depart Exchange 30 heading west on Cable Road
0.10 RIGHT (N) onto Nauset Road running with traffic
0.95 RIGHT (N) to enter the Cape Cod Rail Trail

4.6 RIGHT (E) onto Lecount Hollow Road 5.25 LEFT (N) onto Ocean View Drive

6.2 Arrive at Exchange 31

VAN ROUTE:

0.0 Depart Exchange 30 heading west on Cable Road

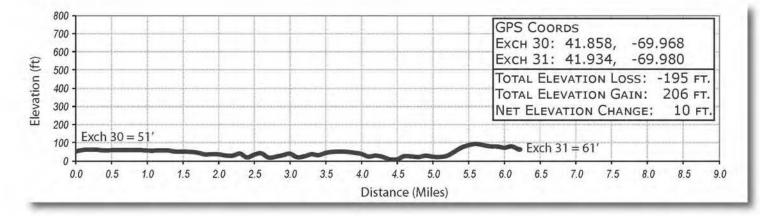
0.2 RIGHT (N) onto Nauset Road 1.3 RIGHT (N) onto Highway 6 (No

vehicles on Marconi Beach Rd)

4.9 RIGHT (E) onto Lecount Hollow Road

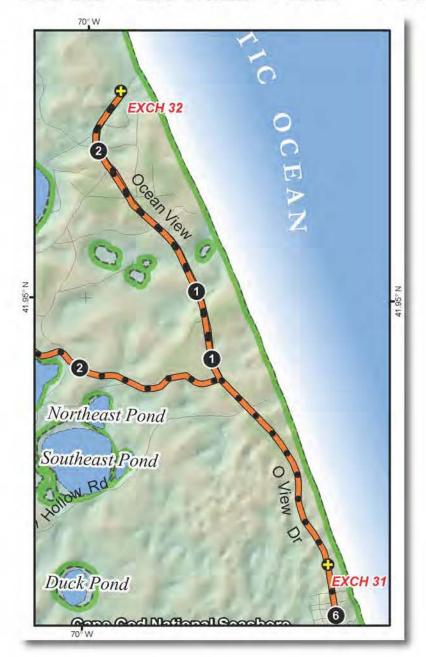
5.6 LEFT (N) onto Ocean View Drive

6.5 Arrive at Exchange 31





LEG 32 -- 2.3 MILES -- EASY -- FULL VAN SUPPORT



LEG 32 - 2.3 MILES - EASY

Newcomb Beach 1175 Gross Hill Road Wellfeet, MA 02667 41°57'44.43"N 69°59'50.45"W

6:45 AM-4:15PM

Straight shot down Ocean View Drive!

LEG LEGEND:

- 0.0 Depart Exchange 31 heading north on Ocean View Drive
- 1.9 Ocean View becomes Gross Hill Drive
- 2.3 Arrive at Exchange 32

VAN ROUTE:

(Follow Runner Directions)

- 0.0 Depart Exchange 31 heading north on Ocean View Drive
- 1.9 Ocean View becomes Gross Hill Drive
- 2.3 Arrive at Exchange 32

