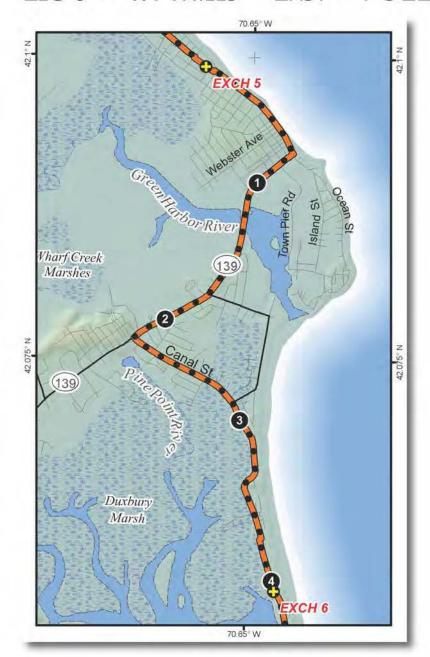
Leg 6 -- 4.1 Miles -- Easy -- FULL VAN SUPPORT



LEG 6 -- 4.1 MILES -- EASY

Duxbury Beach 260 Gurnet R. Duxbury, MA 02332 42° 3'20.99"N 70°38'48.29"W

7:30 AM - 8:00 PM

LEG NOTES:

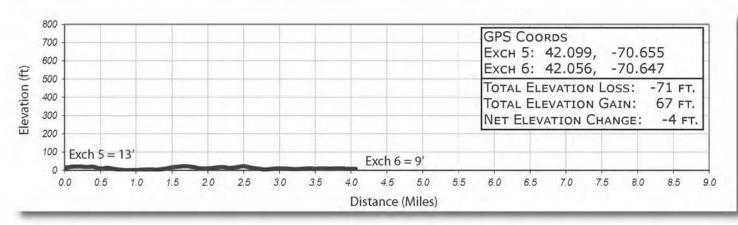
As you depart Exchange 6, please follow the van directions as absolutely no Ragnar vans are allowed on the Powder Point Bridge!

LEG LEGEND:

- 0.0 Depart Exchange 5 heading south on Ocean Street
- 0.75 RIGHT (W) onto Dyke Road/Highway139. Road becomes Careswell Street.
- Turn LEFT (S) onto Canal Street. Road becomes Gurnet Road.
- 4.1 Arrive at Exchange 6: 260 Gurnet R. Duxbury, MA 02332

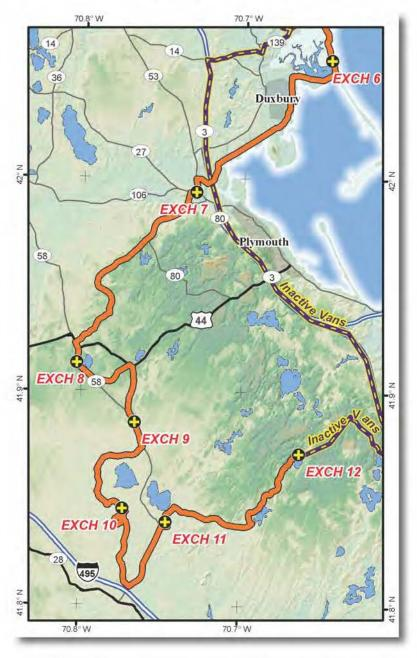
VAN ROUTE:

Van drivers please use extra caution driving down Canal Street. You will be sharing this narrow road with runners and two-way van traffic.





VAN 2 -- LEGS 7-12 -- 37.5 MILES



EXCHANGE 12b ADDRESS: Forestdale School 151 MA 130 Forestdate, MA 02644

This is a VIRTUAL EXCHANGE. Let van 1 know when you arrive and their runner will depart virtual exchange 12b. Go straight to exchange 18 after you pick up your runner from exchange 12a. YOU WILL NOT MEET VAN 1 AT THIS EXCHANGE. PLEASE GO STRAIGHT TO EXCHANGE 18 TO MEET VAN ONE AND START YOUR RUNNER FROM THERE.

INACTIVE VAN DIRECTIONS TO EXCHANGE 12b:

- 0.0 Head North on Gurnet Rd toward Pine Point Road
- 1.8 LEFT onto MA-139 E/ Careswell St
- 4.9 Slight RIGHT onto MA-14 W
- 5.7 Merge onto MA-3 S and continue for 26 miles
- 32.1 Take Exit 2 for MA-130 toward Sandwich/Mashpee and continue for 3 miles
- 35.3 RIGHT onto Bill Richards drive

